

11th Annual MAFSM Conference

Maryland Associatation of Floodplain and Stormwater Managers

Thursday, October 15, 2015 Maritime Institute, Linthicum Heights, Maryland



"Snapshots of Floodplain and Stormwater Management"



ATKINS



Stantec









"Snapshots of Floodplain and Stormwater Management"

Welcome



The Association

- Organized in 2004
- Official state chapter of Association of State Floodplain Managers (ASFPM) in 2006
- 140 members from
 - Local, State, and Federal government and the private sector throughout Maryland
 - Engineers, planners, GIS professionals, project managers, floodplain scientists, local officials

Then...

- First conference in 2005
- Single day
- 7 speakers
- 60 attendees



Now..

- 11th Annual Conference
- Three days of events including
 - o CFM Refresher Training
 - o Day-long conference
 - Over 30 technical presentations
 - Exhibitors
 - Sponsors
 - o Field Tour
 - o CFM Exam
- 140 Attendees








"Snapshots of Floodplain and Stormwater Management"

Thank You



Thank you!







Thank you!





Thank you

ATKINS













Thank you













Thank you








"Snapshots of Floodplain and Stormwater Management"

Housekeeping



Field Tour – Spots Available





- Arthur Sherwood
 Environmental Education
 Center, Annapolis
- Tomorrow 10 am 3 pm
- 3 parallel CECs towards CFM
- Research boat within sight of the Bay Bridge
- Biological sampling, test water quality, dredge for oysters
- Lunch provided



Rooms

Auditorium

A300

Bridge Room



Digital Photo Contest

- Highlight beauty of Maryland's scenic waterways or water structures
- Received 16 entries
- Winner announced at lunch
- \$50 gift card and image displayed on the MAFSM website



Digital Photo Contest



Maryland Association of Floodplain and Stormwater Manager's

PHOTO CONTEST BALLOT: Please Choose Only One Photo Snapshots of Floodplain and Stormwater Management

- 1 Assateague Ponies
- 2 Black and White Sunset
- 3 Catch Ya Later
- 4 Choptank Lighthouse
- 5 Conowingo Dam _Flight
- 6 Conowingo Dam_The Catch 7 - Conowingo Dam_The Landing
- 8 Crab Pots

- 9 Foggy Mourning
- 10 Hunting and Fishing
- 11 No Hope
- 12 OC Golf Sunset
- 13 Soft Crab
- 14 Solitude
- 15 Sunset on the Narrows
- Please view the photos on display at the following locations: the laptop located at the registration table and scrolling on-screen prior to all sessions before Noon (in the AUDITORIUM, ROOM A300, and the BRIDGE

VOTE FOR YOUR FAVORITE PHOTO BY PLACING THIS BALLOT INTO THE COLLECTION BOX LOCATED AT THE REGISTRATION TABLE BEFORE LUNCH.

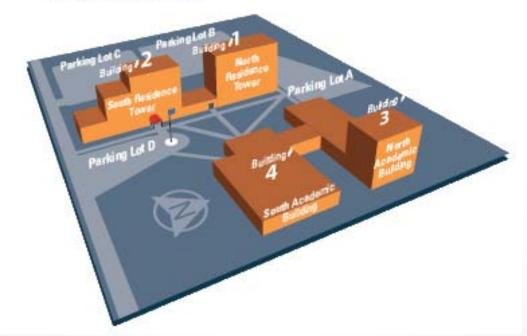
THE WINNER WILL BE ANNOUNCED DURING LUNCH AT THE MAFSM BUSINESS MEETING.

- Photos located
 - Registration table and
 - o Scrolling on-screen prior to all am sessions
- Vote for your favorite only one!
- Place ballot into the collection box at registration table before lunch

Lunch

- Private dining room in back of cafeteria
- Lunchtime speakers

CCMIT Campus Map





Attendance Prizes

- It's not over 'til it's over!
- Great afternoon content
- Drawing for gift cards at the final sessions



Certificates and Survey

- Certificates of Attendance will be emailed to attendees after the conference
- Please complete the accompanying survey



Social

 Please join us for complimentary appetizers and refreshments in the Memorabilia Room adjacent to the Registration Area at the close of the conference





"Snapshots of Floodplain and Stormwater Management"

Keynote



Sandra K. Knight, PhD, PE, D.WRE, D.NE



 Director of the University of Maryland Center for Disaster Resilience, College Park



Invited Speakers

- Dave Guignet, PE, State NFIP Coordinator, Maryland Department of the Environment
- Hal Van Aller, Sediment, Stormwater and Dam Safety, Maryland Department of the Environment

